

Leon County Department of Development Support and Environmental Management

Street Naming Notification Information for Leon County And The City of Tallahassee, FL April 2018





Leon County Department of Development Support and Environmental Management

DATE: April 30, 2018

TO: Distribution List

FROM: Lisa Scott, Addressing Program Coordinator

SUBJECT: NOTICE OF NEW STREET NAMES, STREET RENAMES AND

CLARIFICATIONS FOR LEON COUNTY AND THE CITY OF

TALLAHASSEE.

The Department of Development Support and Environmental Management has approved this information packet for both Leon County and the City of Tallahassee. A location map of each street has also been included for reference.

Leon County Street Name Notices

Located in the new "*Dempsey Office Park*" – In Township and section 11-23, 1N 1E. The following street names have been approved as public and paved.

- 1. Norton Dr with an address range of 300-325.
- 2. Norton Ln with an address range of 4000-4020.
- 3. Kelcey Ct with an address range of 4010 4023.

Located in the new "Bannerman Crossing North" – In Township and Section 14-22, 2N 1E. "Beech Ridge Pl" which is public and paved with an address range of 3321-3329.

Not located in a recorded subdivision "Lance Maxwell Residential ASAP" – "*Rhoden Cove Ct*" – In Township and Section 21-01-1N 1W. The street is private and paved with an address range of 3600-3620.

Not located in a recorded subdivision "Dickey 2.1.9 – "Arthur Dickey Ln" – In Township and Section 24-01, 2N 1W. This street is private and unpaved with an address range of 700-740.

Located in "*Lexington Parc*" (f.k.a March Creek) Subdivision – In Township and Section, 31, 01, 1S 1E. All streets are public and paved.

- 1. Lexington Creek Dr with an address range of 5153-5189.
- 2. Lexington Parc Dr with an address range of 2252-2297.
- 3. Lexington Pond Way with an address range of 5200-5228.
- 4. Lexington Point Ln with an address range of 5200-5228.

Leon County Street Name Clarification Notices

Not located in a recorded subdivision – "Solomon Ct" - In Township and Section 11-23, 1N 1E
This street name has been realigned and the access point relocated. The street is private and paved
with an address range of 2045-2070.



The City of Tallahassee New Street Name Notifications

For the street address, ranges please contact the City of Tallahassee Growth Management Department At (850) 891-7100.

The City of Tallahassee Newly Assigned Street Name Notifications

Located in Southwood LDR-5 Phase I – In Township and Section 31-10, 1S 1E. All streets are paved and public.

- 1. Jasmine Hill Rd extended.
- 2. Grove Landing Ct.
- 3. Mount Vernon Ln.
- 4. Blue Ridge Dr. stub out undeveloped.

Located in Woodland Place recorded subdivision – In Township and Section 31-01, 1S 1E. The streets are public and paved.

- 1. Leaning Oak Trl.
- 2. Willow Crossing Dr.

Located in Enclave @ Seminole Manor recorded subdivision – "<u>CATES Ct"</u> – In Township and Section 41-05 1S 1W. The street is public and paved.

City of Tallahassee Street Name Clarifications

Located in Township and Section 31-01, 1S 1E. – "TMH Ct" - no longer exist and has been rescinded. Please delete this street name from your tracking systems.

Located in Township and Section 41-02, 1S 1W - "LBI Dr" – please update your tracking systems with the location of this private and paved street.

Leon County FL New Street Name Location Map



Leon County Department of Development Support and Environmental Management Development Services Addressing Unit Renaissance Center - 2nd Floor 435 N. Macomb Street Tallahassee, FL 32301 Phone: (850) 606-1300 Fax:(850) 606-1301

"Dempsey Office Park Located in Township and Section 11-23, 1N 1E.

- 1. Norton Dr. with an address range of 300-325.
- 2. Norton Ln with an address range of 4000-4020.
- 3. Kelcey Ct with an address range of 4010-4023.

The newly named roadways are public and paved.

Street sign fees are due to the LC /Public Works Department.





Leon County FL New Street Name Location Map BEECH RIDGE TRL

EASE_TYPE ABANDONED

ACCESS

CONSERVATION

CONSERVATION DRAINAGE

DEEDED RIGHT OF WAY DRAINAGE FI FCTRIC ELECTRIC

GAS

MISCELLANEOUS

RIGHT OF WAY

SEWER

SIDEWALK UTILITY
WARRANTY DEED WATER

Leon County Department of Development Support and Environmental Management **Development Services** Addressing Unit Renaissance Center - 2nd Floor 435 N. Macomb Street Tallahassee, FL 32301 Phone: (850) 606-1300 Fax:(850) 606-1301

Date Drawn: January 2018

Bannerman Northside Commercial Development

Located in Township and Section 14-22, 2N 1E Beech Ridge Pl. The address range is 3321-3329

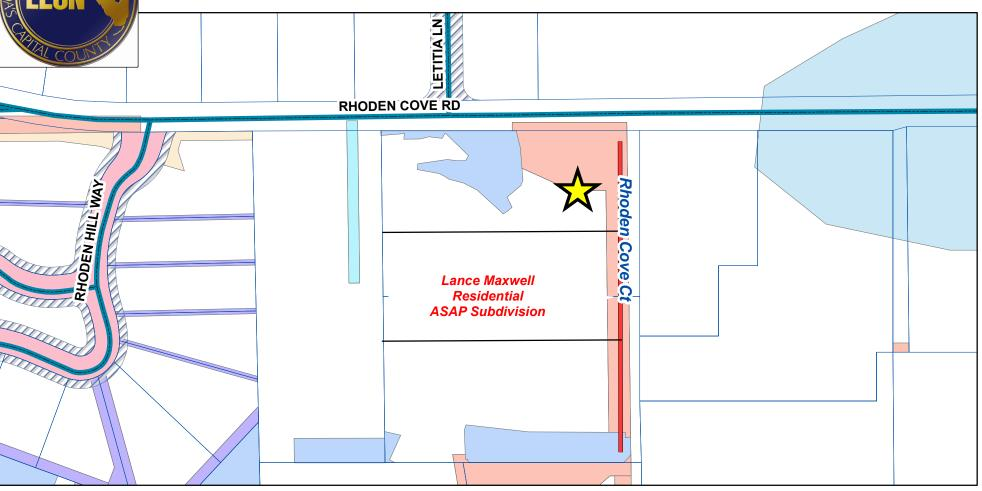
A Street Sign fee is required at the Leon County Public Works Operations Division For more information contact (850) 606-1400.







Leon County FL New Street Name Location Map



<all other values ASE_TYPE ABANDONED ACCESS CONSERVATION CONSERVATION DRAINA
DEEDED RIGHT OF WAY DRAINAGE ELECTRIC MISCELLANEOUS RIGHT OF WAY SEWER SIDEWALK UTILITY WARRANTY DEED WATER floodhn

Leon County Department of Development Support and Environmental Management Development Services Addressing Unit Renaissance Center - 2nd Floor 435 N. Macomb Street Tallahassee, FL 32301 Phone: (850) 606-1300 Fax:(850) 606-1301

Date Drawn: January 2018

Located in Township and Section 21-01, 1N 1W.

"Rhoden Cove Ct"

The street is private and paved, with an address range of 3600-3620.





Leon County FL New Street Name Location Map Dickey 2:1.9 SHADY CREST LN Development **Arthur Dickey Ln** RASPBERRY WAY

Figure 1

Gal Other values 2

Javanuer 2

Janana 2

Jana

Leon County Department of Development Support and Environmental Management Development Services Addressing Unit Renaissance Center - 2nd Floor 435 N. Macomb Street Tallahassee, FL 32301 Phone: (850) 606-1300 Fax:(850) 606-1301

Date Drawn: January 2018

Located in Township and Section 24-01, 2N 1W. Dickey 2.1.9 Family Heir Development

"Arthur Dickey Ln" The address range is 700-740.

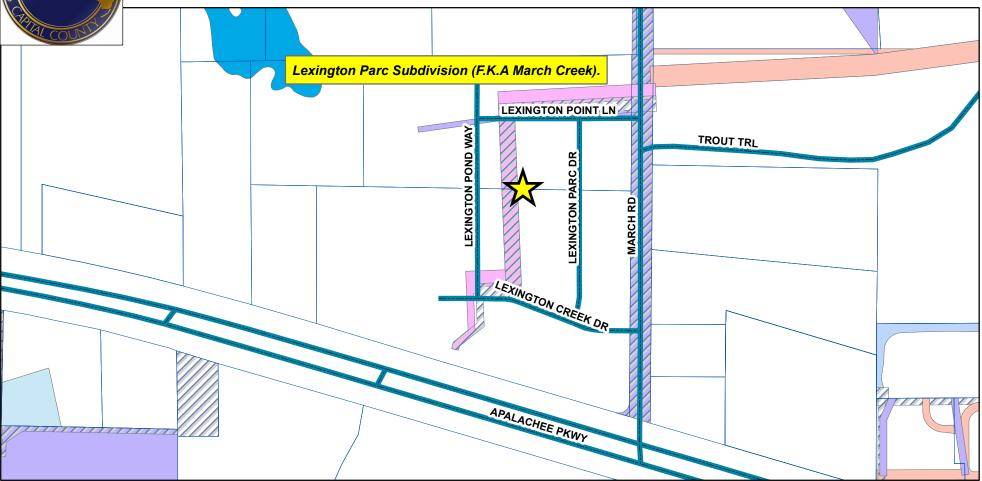
A Street Sign fee is required at the Leon County Public Works Department. For more information contact (850) 606-1400.







Leon County FL New Street Name Location Map





Leon County Department of Development Support and Environmental Management Development Services Addressing Unit Renaissance Center - 2nd Floor 435 N. Macomb Street Tallahassee, Fl. 23201 Phone: (850) 606-1300 Fax:(850) 606-1301

Date Drawn: April 2018

"Lexington Parc (F.K.A March Creek) Subdivision Located in Township and Section 31-01, 1S 1E All streets are public and paved.

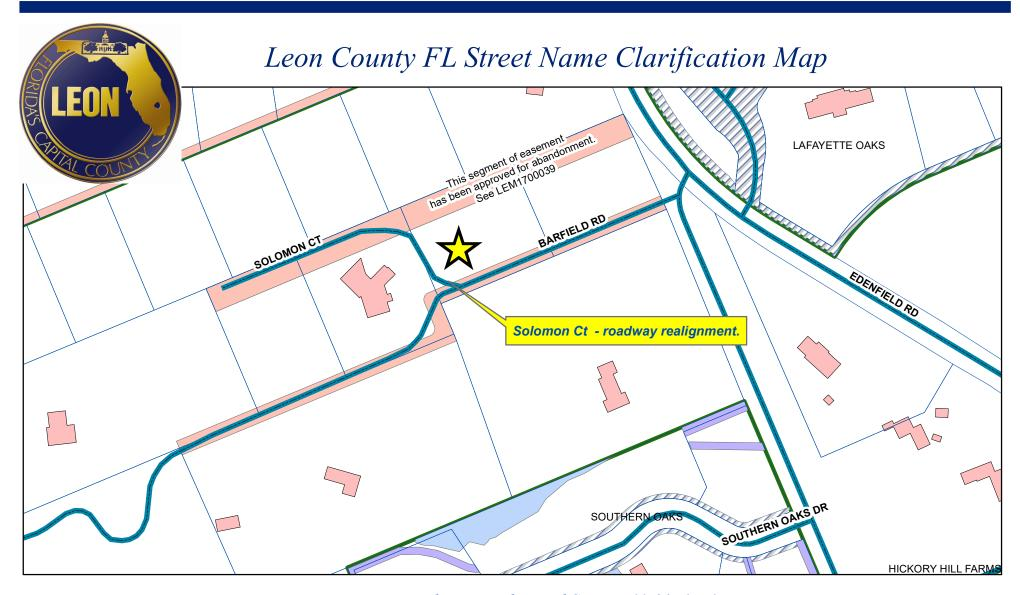
- 1. Lexington Creek Dr address range is: 5153-5189.
- 2. Lexington Parc Dr address range is: 2252-2297.
- 3. Lexington Pond Way address range is: 2340-2390.
- 4. Lexington Point Ln address range is: 5200-5228.





TE: This product has been compiled from the most accurate source data from Leon County, the City of Tallahassee, and the Leon County Property Appraiser's Office. However, this product is for reference purposes only and is not to be construed as a legal document or survey instrument. Any reliance on the information contained herein is at the user's own risk. Leon County, the City of Tallahassee, and the Leon County Property Appraiser's Office assume no responsibility for any use of the information contained herein or any loss resulting therefrom.

For street sign fees contact the Leon County Public Works Department at (850) 606-1400.





Leon County Department of Development Support and Environmental Management Development Services Addressing Unit Renaissance Center - 2nd Floor 435 N. Macomb Street Tallahasse, Fl. 2301 Phone: (850) 606-1301 Fax:(850) 606-1301

Date Drawn: February 2018

Located in Township and Section 11-23, 1N 1E.
"Solomon Ct"
The roadway is private and paved, with an address range of

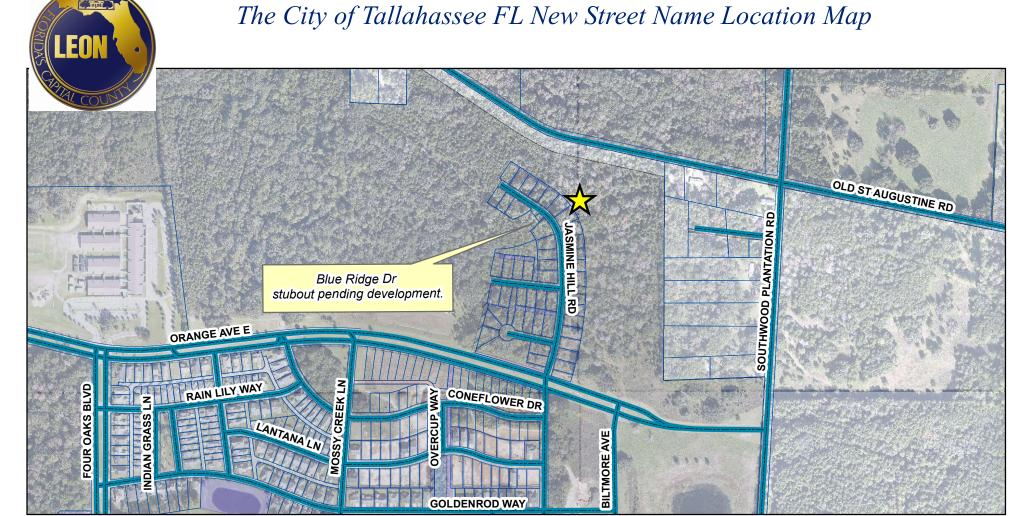
The roadway is private and paved, with an address range of 2045-2070

Please update your tracking systems to reflect the realignment and access point for this street.

Contact the Leon County Public Works Department at (850) 606-1400 for location of the street sign.







Southwood LDR-5 Phase I In Township and Section 31-10, 1S 1E. The subdivision is public and paved.

EASE_TYPE Leon County Department of **Development Support** ACCESS CONSERVATION and Environmental Management CONSERVATION DRAINAG **Development Services** DEEDED RIGHT OF WAY Addressing Unit DRAINAGE Renaissance Center - 2nd Floor ELECTRIC GAS 435 N. Macomb Street MISCELLANEOUS Tallahassee, FL 32301 RIGHT OF WAY SEWER Phone: (850) 606-1300 SIDEWALK Fax:(850) 606-1301 UTILITY WARRANTY DEED WATER Date Drawn: April 2018 exclusive easeme floodhn Hydro

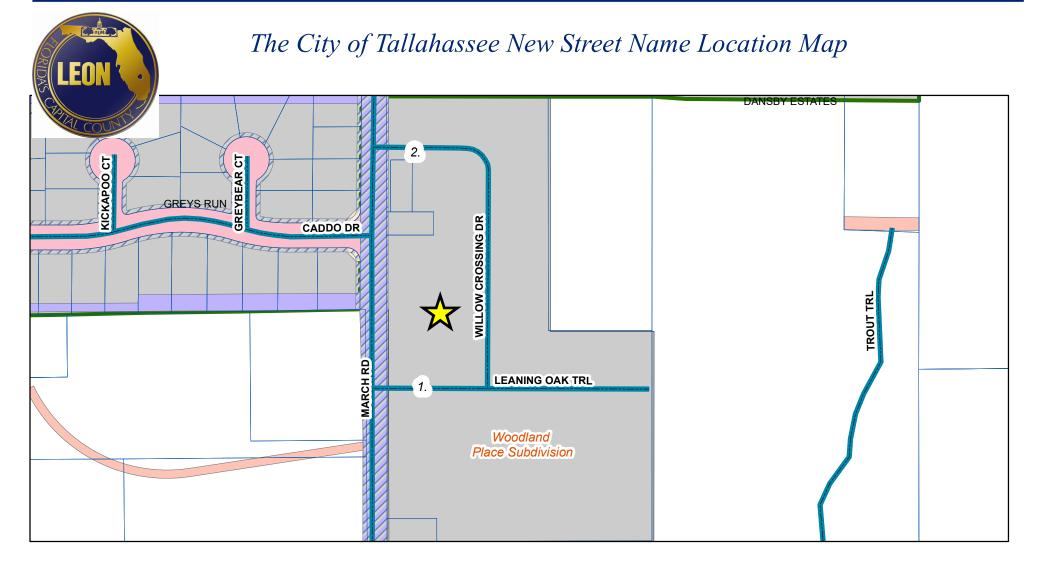
1. Jasmine Hill Rd - extended.

- 2. Grove Landing Ct.
- 3. Mount Vernon Ln.
- 4. Blue Ridge Dr. stub out undeveloped.

For address ranges contact the City of Tallahassee Growth Management Department at (850) 891-7100.









Leon County Department of Development Support and Environmental Management Development Services Addressing Unit Renaissance Center - 2nd Floor 435 N. Macomb Street Tallahassee, FL 32301 Phone: (850) 606-1300 Fax: (850) 606-1301

Date Drawn: April 2018

Woodland Place Public Subdivision Located in Township and Section 31-01, 1S 1E.

- 1. Leaning Oak Trl. street is public and paved.
- 2. Willow Crossing Dr. street is public and paved.

For updated address ranges contact the City of Tallahassee Growth Management at (850) 891-7100.





City of Tallahassee FL New Street Name Location Map



ASE_TYPE ABANDONED

ACCESS

CONSERVATION

CONSERVATION DRAINAL

DEEDED RIGHT OF WAY DRAINAGE ELECTRIC GAS GAS
MISCELLANEOUS
RIGHT OF WAY
SEWER
SIDEWALK
UTILITY
WARRANTY DEED
WATER

Leon County Department of **Development Support** and Environmental Management Development Services Addressing Unit Renaissance Center - 2nd Floor 435 N. Macomb Street Tallahassee, FL 32301 Phone: (850) 606-1300 Fax:(850) 606-1301 Date Drawn: April 2018

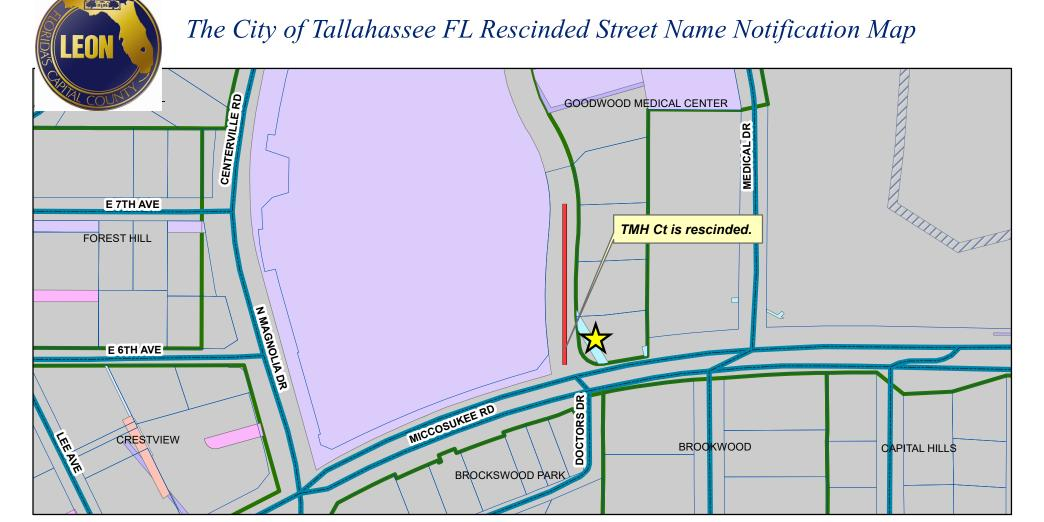
Located in the Enclave @ Seminole Manor In Township and Section 41-05, 1S 1W.

"Cates Ct" - which is public and paved.

For update address ranges contact the City of Tallahassee Growth Management at (850) 891-7100.









Leon County Department of Development Support and Environmental Management Development Services Addressing Unit Renaissance Center - 2nd Floor 435 N. Macomb Street Tallahassee, FL 32301 Phone: (850) 606-1300 Fax:(850) 606-1301

Date Drawn: April 2018

Located in Township and Section 31-01, 1S 1E.

TMH CT.

No longer exist and has been rescinded.

Please remove this

street name from your tracking list.

Note: Street Sign removal is necessary.





City of Tallahassee FL Street Name Clarification Map AIRPORT DR LBI Dr. LAKE BRADFORD RD



Leon County Department of Development Support and Environmental Management Development Services Addressing Unit Renaissance Center - 2nd Floor 435 N. Macomb Street Tallahassee, FL 32301 Phone: (850) 606-1300 Fax:(850) 606-1301

Date Drawn: December 2017

Located in Township and Section 41-02, 1S 1W

"LBI Dr"

This access easement is private and paved. With an address range of 1101 -11200.

For update address ranges contact the City of Tallahassee Growth Management at (850) 891-7100.



